# 2020 Annual Report

DEDICATED TO IMPROVING THE HEALTH OF STREAMS AND WATERSHEDS OF OREGON'S CENTRAL COAST



# LETTER FROM THE CHAIR



# Being close to the ground

has made this incredibly challenging year a bit easier for me personally - our trees are growing and I get to scope out salmon spawning on the gravel. It makes me hopeful to see the progress being made on watershed restoration and the growth of relationships, young and old. I am so pleased to have such an amazing group of talented, committed folks on our team.

We recently completed a short document "A Celebration - Over a quarter Centuary of Conservation on the Central Coast". Sharing the successes and partnership becomes even more real when one gets to see photos of friends and the full scope of completed projects.

The leadership from the Administrative Committee, Technical Team, and the Council at large continues to provide clear direction for restoration. A number of big projects were completed in 2020, some of which are described in the following pages.

With Covid 19 hampering us throughout the year our 'Climate and Carbon' speaker series was not able to be completed because we want these events to be interactive. We plan on bringing the series back in mid-2021.

In late 2020 our staff ushered us into the new age of Zoom meetings and we were able to present information about our completed restoration projects. We have found that the reach has been impressive. This interest in restoration actions reinforces our efforts. How our community engagement and volunteer work sessions move forward this spring & summer is yet to be determined but I expect our momentum will carry on

into the future with smaller work sessions and social distancing the new norm.

MCWC efforts related to the full range of watershed health issues on the Central Coast including the Mid-Coast Water Planning Partnership for drinking water and storage for Newport and other communities, as well as the Siletz Business Plan for coho recovery were put on hold for the most part in 2020.

While there are many challenges to improving water quality and salmon recovery at a regional scale, our efforts—linked together in partnerships with focused strategies here on the Mid-Coast—can help maintain and restore habitats crucial to multiple species and ecological processes for decades to come.

### **Paul Engelmeyer** Ten Mile Sanctuary

Ten Mile Sanctuary Manager, Portland Audubon Society & Central Coast Preserve Manager, The Wetlands Conservancy

#### 2020 BOARD OF DIRECTORS

Anne Sigleo, Bill Montgomery, Don Larsen, Elmer Osling, Fran Recht, Jeff Feldner, Jennifer Beathe, Joe Rohleder, Joe Steere, Mark Saelens, Mike Broili, Paul Engelmeyer

# 2020 BY THE NUMBERS

- **2** LARGE SCALE RESTORATION PROJECTS IMPLEMENTED
- **4** PREVIOUS RESTORATION PROJECTS MAINTAINED
- **8** NEW LANDOWNERS ENGAGED
- **22** ACRES OF RIPARIAN ZONE MAINTAINED
- **25** STREAM SITES IN THE ALSEA MONITORED FOR TEMPERATURE
- **47** SITES SAMPLED AND ANALYZED FOR ENVIRONMENTAL DNA
- **48** ACRES OF RIPARIAN ZONE PLANTED WITH NATIVE SPECIES
- **68** ACRES OF INCREASED FLOODPLAIN CONNECTIVITY
- 1,300 FEET OF DIKE LOWERED TO NATURAL TIDAL LEVEE ELEVATION

**2,400** LINEAR FEET OF NEW TIDAL CHANNELS INITIATED

OVER **1,500** SALVAGED WOOD PIECES UTILIZED FOR RESTORATION

**10,000** CUBIC YARDS OF NON-NATIVE FILL REMOVED FROM FLOODPLAIN AREAS



Freshwater mussels are filter feeders and help clean the stream. Many species in the US are thought to be imperiled. Mussels are one of the organisims the MCWC is helping map the distribution of through the use of eDNA technology.

CONTACT PHONE US (541)265-9195 WEBSITE midcoastwatersheds.org MAILING ADDRESS PO Box 742 South Beach, OR 97366

PHYSICAL ADDRESS 411 NE Avery Street, Suite B Newport, OR 97365 PHOTO CREDITS Peter Vince, MCWC Staff, Board & Friends



Big Cr. Floodplain Restoration

This \$425,000 restoration project took place on the lower reaches of Big Creek, about 10 miles south of Yachats. It created 14 acres of floodplain habitat, restored wetlands, established 10 in-stream habitat structures along a half mile of stream, and placed over 200 logs on the floodplain. It was designed to benefit multiple fish species, including threatened coho salmon, as well as Chinook, steelhead trout, cutthroat trout, lamprey species, and eulachon. The project will also benefit numerous other wildlife species such as the endangered Oregon silverspot butterfly and beaver. In fact, several of the habitat structures were designed to act as beaver dam "anchors" to encourage dam building and long term residence. That way these "ecosystem engineers" will continue to create and maintain healthy stream habitat long after the crews and heavy equipment have moved out.



We used Trask Design and Construction, a family owned and operated business from Alsea/Corvallis, for this project. They are great to work with and have a real passion and expertise when it comes to this kind of work. We try to hire local contactors wherever possible to keep money flowing in the local community.

There were also two contractors hired to watch all the excavation work to ensure that no cultural resources were damaged. Tribal representatives of CTCLUSI were also on site before and during construction as the area is considered to be very important for Tribal groups. Bryan Gillooly, Restoration Projects Manager for the Tribe said of the project "the Tribe greatly appreciates the opportunity to partner on these aquatic restoration projects. The project at Big Creek demonstrates the hard work and inclusiveness of the Mid-Coast Watersheds Council and their partners as they endeavor to restore native fish for the next seven generations."

A majority of the Big Creek basin is relatively undisturbed and in excellent condition. Most of the watershed is publicly owned forest lands, and a subset is designated as Wilderness Area. This makes this project in the lower reaches of the watershed all the more important as it focuses on areas of degradation in an otherwise healthy watershed. These improvements will provide additional slow-water habitat for salmon juveniles during a critical stage of their life cycle.

Jeff Feldner, a former commercial fisherman who serves on the MCWC Board of Directors, emphasized the importance of this project: "We know that adult salmon will benefit from the protected pool habitat that the wood structures create in the stream and from the overhanging native vegetation. Even more important is the habitat we've created for the vulnerable young salmon that would otherwise be washed to sea. Now they'll be able to shelter in the wetlands and on the floodplain when the stream spreads out its force during high flow events. It's great to be a part of positive work like this."

**Project partners and funders:** Oregon Parks and Recreation Department (OPRD), U.S. Forest Service (USFS), Oregon Department of Fish and Wildlife (ODFW), Siuslaw Soil and Water Conservation District (SSWCD), the Confederated Tribes of the Coos, Lower Umpqua and Siuslaw Indians (CTCLUSI), Oregon Watershed Enhancement Board (OWEB), Oregon Department of Transportation (ODOT) and the Northwest Oregon Restoration Partnership (NORP).

Maguina Tidal Wetland Restoration

### Estuary Log – Do Not Remove!



Logs provide important habitat for salmon in this estuary. Please help protect salmon habitat.

Over the summer MCWC and partners implemented the Yaquina Bay Tidal Wetland Restoration Project (known as Y-27) on the Yaquina River 1.2 miles upstream from Toledo on The Wetlands Conservancy (TWC) property.

Building on restoration work done in 2001, in this \$739,000 project over 45% of the perimeter dike that limited natural tidal inundation and sediment inputs was lowered to a natural levee elevation to match nearby reference sites. Linear drainage ditches were filled to force tidal flow into existing channels as well as into the 2,400 linear feet of new tidal channels that were excavated where limited tidal channel networks existed. Fill removed from perimeter dikes

was utilized on site to create ecotone slopes - creating elevation bands appropriate for high marsh, scrub-shrub, and spruce swamp vegetation types, which were then planted with a corresponding suite of native species. Over 200 pieces of large wood were installed to create habitat structure and function. Measures were also taken to protect the City of Toledo's source water pipe.

The project's goals were to restore ecological process and function and increase both the quantity and quality of tidal wetland habitats for multiple fish and wildlife species, including Oregon Coast coho, chum, and Chinook salmon, as well as restore forested and scrubshrub vegetation communities.



Lamprey feed on salmon as do salmon feed on lamprey. Healthy populations of one will help the other, and vice versa. This is another organism MCWC is helping track with eDNA

Research has shown that young coho, chum and Chinook salmon benefit greatly from having tidal marshes they can rear in. On the Salmon **River estuary near Lincoln** City juvenile coho that spent extended periods of time in restored tidal wetland habitats accounted for a full 20-35% of the adults returning to spawn a few years later. Similarly, but to an even greater degree, more than 50% of the returning adult Chinook salmon had also spent more time as young salmon in the nutrient rich and protected waters of the estuary. We expect this tidal wetland site to provide similar benefits for the Yaquina for many years to come.

**Project partners and funders:** The Wetlands Conservancy, the Confederated Tribes of Siletz Indians, Pacific States Marine Fisheries Commission, Oregon Department of Fish and Wildlife, Oregon Watershed Enhancement Board, US Fish and Wildlife Service, Pacific Marine and Estuarine Fish Habitat Partnership, the Oregon Wildlife Foundation, and the City of Toledo



# **COORDINATOR** CORNER



What's left to say about 2020?

With so much disruption in everyone's daily life due to the outbreak of Covid-19, this has been a challenging year on many fronts. However, with challenges come opportunities, and the MCWC rolled with the punches of 2020, and learned how to better engage with our community remotely.

The most obvious change in 2020 was the cancellation of our monthly community meetings, and the postponement of our very popular Carbon Lecture series, "From Ridgetop to Reefs". Our community meetings, held the first Thursday of each month, were one of the best ways for us to connect with all of you. At the meetings, we offer council updates, a chance for folks to announce other community events, and usually have a guest presenter so we can all learn something new about watersheds and the great work going on in our area. Some light snacks never hurt, but the real action is always in the small conversations when we can all convene together- "seeds" that can grow into restoration projects, community outreach efforts, or just a good laugh between some friends and partners. We will greatly welcome meeting again when it is safe to do so.

Another obvious change was the cancellation of most of our volunteer driven planting and nursery efforts. We were able to continue some small scale. work at the nursery towards the end of the year, but we were not able to invite the community to the events and increase our work force to get more work done. We also had to change up our planting plan, because it was designed with volunteer efforts in mind. Fortunately, we were able to complete our planting work, albeit with less donuts and less laughs!

Our work at the Beaver Creek Conservation Nursery was also greatly affected, when Oregon State Parks and Recreation Department (OPRD) had to lay off their staff member who built the nursery, and covered the nursery workload for OPRD, due to Covid-19 budget shortfalls. MCWC stepped in and worked out an agreement with OPRD in summer, 2020 to operate the nursery in the meantime.

Despite the challenges of the year, we were able to complete all the major projects we had planned for the summer implementation period, that work is highlighted elsewhere in this annual report. Both major projects were completed on time and within budget, no small task for projects with budgets that were created in a pre-covid-19 world!

As we enter 2021, we know all these challenges won't be gone immediately. We're as eager as all of you to get back to "normal", and we're counting the days until that happens. For now, we'll connect where we can, zoom meetings and phone calls, but we know, not too far down the road, we'll all be back together at least once a month, learning something new, and eating some great snacks!

Evan Hayduk Council Coordinator

**2020** FINANCIAL REPORT

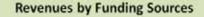
#### Revenues:

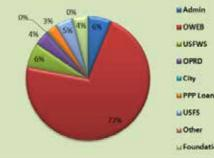
Federal Grant Receipts State Grant Receipts Administrative Receipts Donations Receipts Foundation Receipts Interest Income Other Receipts

\$416,282 \$721,492 \$72,948 \$3,450 \$26,299 \$5 \$207

Total Revenues

\$1,240,682





# COMMUNITY CONNECTIONS



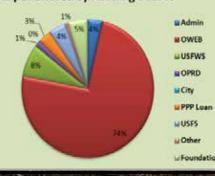








**Expenditures by Funding Source** 



#### Expenditures:

Demonal Comisso	6440 400
Personal Services	\$118,493
Material and Supplies	\$29,004
Administration Expenses	\$72,948
Office Rent	\$9,750
Contract Services	\$840,045
Internet and Telephone Services	\$1,387
Travel and Conferences	\$9,176
Office Expenses	\$6,446
Permit Expenses	\$7,853
Total Expenditures	\$1,095,101

This financial report was prepared by our fantastic Fiscal Manager, Tanya Graham Thanks Tanya!



# TARRYOR. SUPPORTERS & VOLUNTEERS

Aaron, Katie, Leo, & Ona Duzik **Alicia Foster Andy Doremus Anne Sigleo Anna Miller** Audubon Society of Portland **Barbara Lachenbuch Barry McPherson Benton County Benton Soil and Water Conservation District Bill Montgomery Bill Roth Brad Loveland Brandon Larrabee Brett Montague Bureau of Land Management Cascade Pacific Resource Conservation and** Development **City of Newport City of Siletz City of Toledo Chris Janigo Colleen Weiler Confederated Tribes of Coos, Lower Umpgua and Siuslaw** Indians **Confederated Tribes of the Siletz** Indians **Dahl Disposal Service Dan Elefant** Dani Jackson **Dave Pickering Dave & Rose Wilson David & Patricia Powell David Smith Dennis Fletcher** Don & June Larsen **Eleri Millier** Fli & Fritz Graham **Elmer Ostling Eva Borthick Fran Recht Georgia-Pacific** 

Hancock Forest Management **Hatfield Marine Science Center Hugh Brown** Institute for Applied Ecology **Jackie Sabin James Bassingthwaite James & Judy Marshall Jennifer Beathe Jeff Feldner Joe Rohleder Joe Steere Joel Keller John Sullivan Joseph Sewall Jovce Sherman Ken Sunday Kevin Topek Kim Hastings** Lane County Larry Kramer Laura Doyle Laurie Hanson **Lincoln County Public Works Lincoln Soil and Water Conservation District** Linda Mallinoff **Mark Baxter Mark Elliot Mark Saelens Mariorie Wolfe Michael Damman Michael Lance Michael Posner Mike Broili Mike Clark Millie Follet Native Fish Society** Natural Resources Conservation Service **Newport Visual Arts Center Oregon Dept. of Environmental Quality Oregon Dept. of Fish and** Wildlife **Oregon Dept. of Forestry** 

#### **Oregon State University Oregon Watershed Enhancement** Board **OSU Extension Service Pacific States Marine Fisheries** Commission **Paul Engelmeyer** Paul Katen **Paul Robertson Peter & Cathy Tronguet Peter Higbee Private Landowners Ron Spies** Salmon Drift Creek Watershed Council Samantha Lonie Scott & Hope Millman **Scott Stouder & Holly Endersby** Seal Rock Water District Siletz Watershed Council Susan Hogg SOLVE **Starker Forests Stephanie Kerns The Press & Outreach Partners** The Nature Conservancy The Wetlands Conservancy **Thompson Sanitary Service Tom Chandler US Army Corps of Engineers US Environmental Protection**

**Oregon Dept. of State Lands** 

**Oregon Parks and Recreation** 

**Oregon Dept. of Water** 

Resources

Dept.

Agency US Fish and Wildlife Service US Forest Service- Siuslaw National Forest Van Eck Forestry Wolf Water Rescources Weyerhaeuser Will Lehman

### **DONATE TODAY** FOR SALMON TOMORROW

The MidCoast Watersheds Council is a 501(c)(3) non-profit organization. All donations are tax deductible and may be sent to our mailing address, or made on our website - MidCoastWatersheds.org